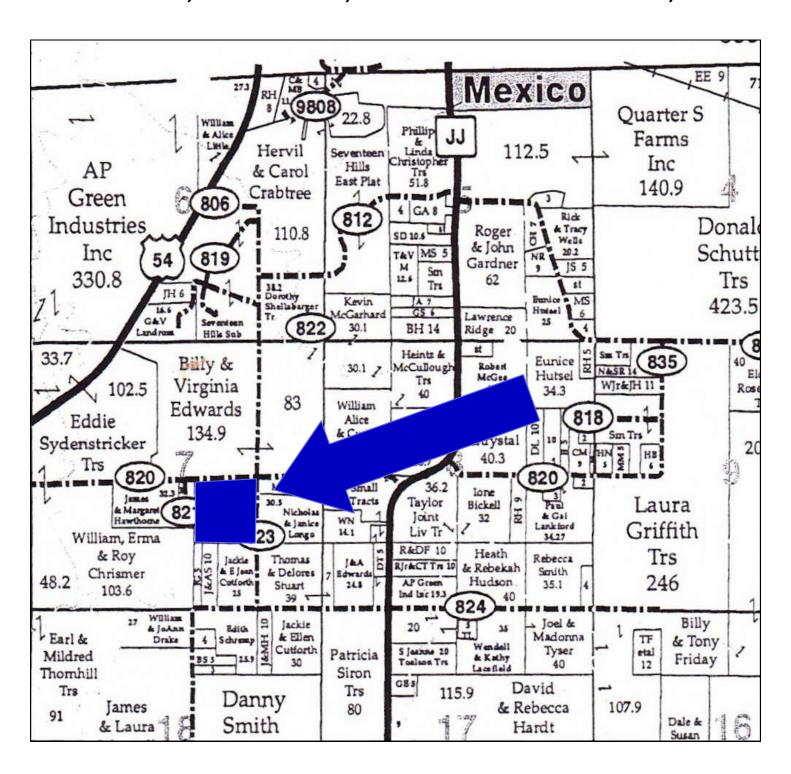
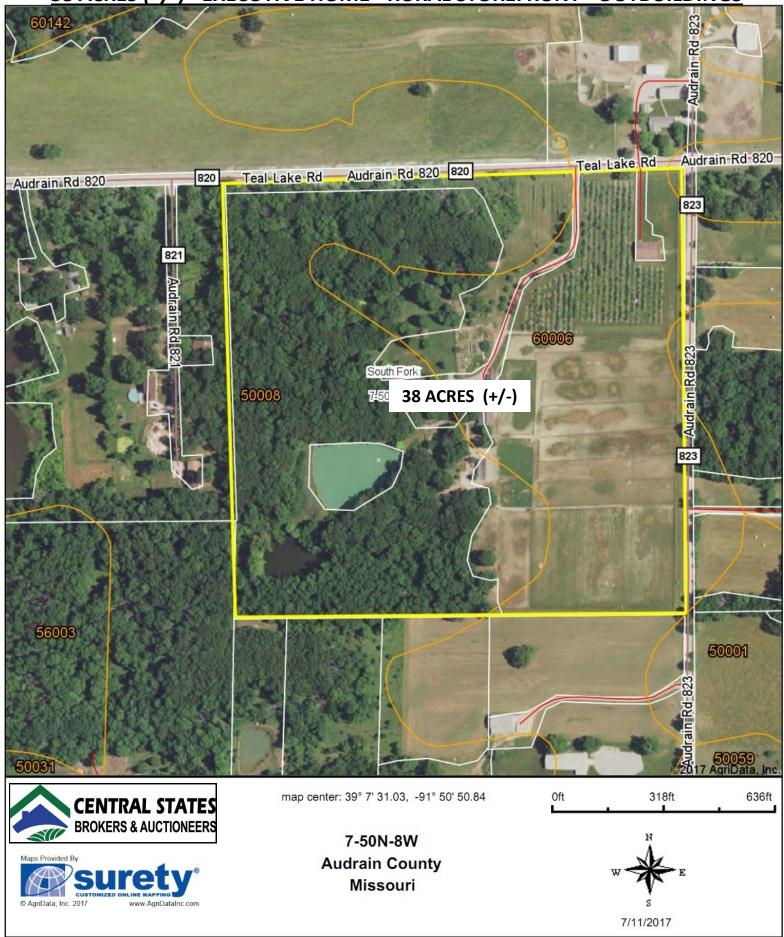
PLAT MAP

38 ACRES (+/-) - EXECUTIVE HOME - RURAL STOREFRONT - OUTBUILDINGS SECTION 7, TOWNSHIP 50N, RANGE 8W OF AUDRAIN COUNTY, MO

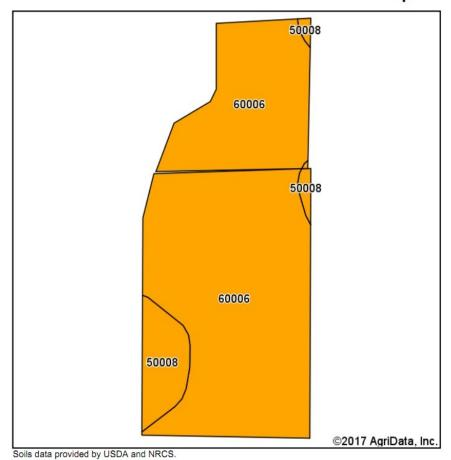


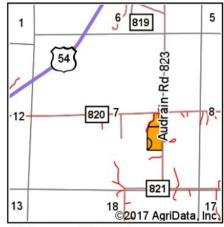
Aerial Map

38 ACRES (+/-) - EXECUTIVE HOME - RURAL STOREFRONT - OUTBUILDINGS



Soils Map





State: Missouri
County: Audrain
Location: 7-50N-8W
Township: South Fork

Acres: 13.44
Date: 7/11/2017



Area Symbol: MO007, Soil Area Version: 19																
	Soil Description	Acres	Percent of field		Non- Irr Class *c	50000010	Common bermudagrass	Caucasian bluestem	Warm season grasses	Alfalfa hay	Orchardgrass red clover	Tall fescue	Soybeans	Winter wheat	Grain sorghum	Oats
60006	Marion silt loam, 2 to 5 percent slopes	12.24	91.1%		Ille	5	8	2	10		7	8	2	2	4	3
50008	Keswick silt loam, 5 to 9 percent slopes, eroded	1.20	8.9%		Ille	5	7	8	8	5	8	7	2	2	4	
Weighted Average						5	7.9	2.5	9.8	0.4	7.1	7.9	2	2	4	2.7

^{*}c: Using Capabilities Class Dominant Condition Aggregation Method

Soils data provided by USDA and NRCS.